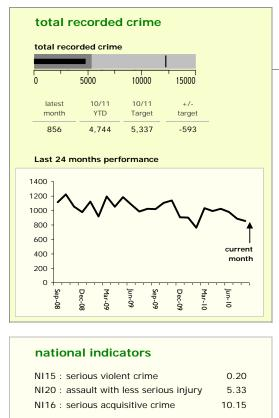

Charnwood Borough : crime reduction dashboard 2010/11 : August 2010





violence against the person

2 14 3000 25 50 75 100 ⁰ assault with less serious injury (NI 20*) 71 500 1000 1500 **N** assault without injury 69 750 150 300 450 600 0 other violence against the person 73 1000 250 500 750 latest serious acquisitive crime (NI16) month 117 2000 3000 1000 0 burglary dwelling 46 500 250 750 1000 theft from vehicle 49 900 300 600 1200 theft twoc 18

serious violent crime (NI15)

366 449 -83 -21.49%* 348 102 246 356 431 -75 * LAA reduction target of 3% 10/11 10/11 +/-YTD Target target 904 697 -207 252 376 -124 314 361 -47 92 124 -32 100 200 300 400 500 0 robbery 39 43 Δ -4 100 150 200 50

latest


month

10/11

YTD

Target

32



top 10 high crime areas

(Rate per 1,000 population)

Loughborough Centre West

Loughborough Bell Foundry

Loughborough Centre South	125
Loughborough Toothill Road	120
Loughborough Canal South	114
Loughborough Woodthorpe	91
Loughborough Ashby East	84
Thurmaston North West	82
Loughborough Derby Road East	79
Thurmaston North East	67

Designed by Jeff Hardy. Produced by the Research and Information Team, Leicestershire County Council

recorded

offences

10/11 YTD

346

162

Data Source : Leicestershire Constabulary CIS (provided by the Performance Review Team)

Contact: jefferson.hardy@leics.gov.uk. 0116 305 7342



target

-18