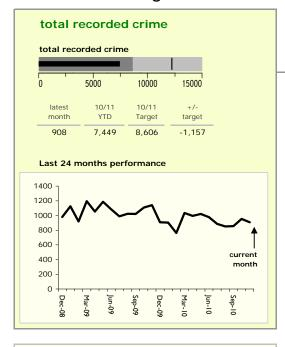

## Charnwood Borough: crime reduction dashboard 2010/11: November 2010

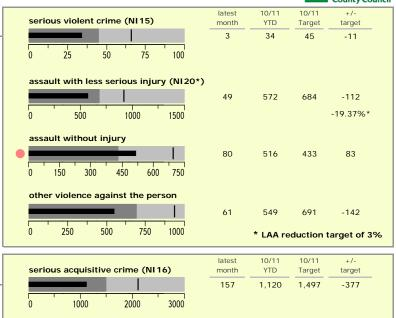






top 10 high crime areas	recorded offences 10/11 YTD
Loughborough Centre West	687
Loughborough Bell Foundry	327
Loughborough Toothill Road	305
Loughborough Centre South	245
<ul><li>Loughborough Canal South</li></ul>	203
Thurmaston North West	185
Loughborough Ashby East	157
Loughborough Derby Road East	144
Loughborough Woodthorpe	140
Birstall Centre	119





latest month	10/11 YTD	10/11 Target	+/- target	
157 1	1,120	1,497	-377	
78 0	461	668	-207	
52 0	459	569	-110	
23	149	184	-35	
4	51	75	-24	
	78 52 23	78 461  52 459  23 149	month         YTD         Target           157         1,120         1,497           78         461         668           52         459         569           23         149         184           4         51         75	month         YTD         Target         target           157         1,120         1,497         -377           78         461         668         -207           52         459         569         -110           23         149         184         -35           4         51         75         -24

other acquisitive crime 0 1125 2250 3375 4500	latest month 310	10/11 YTD 2,484	10/11 Target 2,836	+/- target -352	
burglary other  0 300 600 900 1200	72	522	621	-99	
other theft 0 1000 2000 3000 4000	238	1,962	2,215	-253	

Designed by Jeff Hardy. Produced by the Research and Information Team, Leicestershire County Council

 ${\sf Data\ Source: Leicestershire\ Constabulary\ CIS\ (provided\ by\ the\ Performance\ Review\ Team)}$ 

Contact: jefferson.hardy@leics.gov.uk. 0116 305 7342