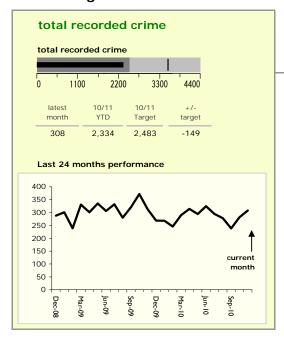

Harborough District: crime reduction dashboard 2010/11: November 2010

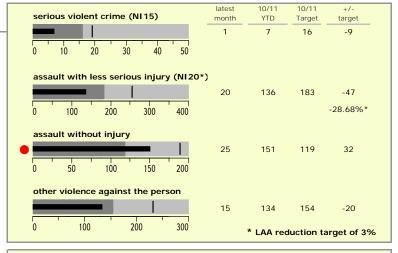




national indicators NI15: serious violent crime 0.13 NI20: assault with less serious injury 2.48 NI16: serious acquisitive crime 6.71 (Rate per 1,000 population)

| top 10 high crime areas | recorded offences 10/11 YTD |
|--------------------------------------|-----------------------------------|
| Lutterworth Centre & Fast | 10/11 YID 179 |
| Lutter worth Centre & East | 179 |
| Little Bowden South | 154 |
| Market Harborough Coventry Road | 141 |
| Misterton, Gilmorton & Swinford | 101 |
| Mkt Harborough E & Welland Ind. Est. | 92 |
| Ullesthorpe & Magna Park | 87 |
| Market Harborough Centre | 84 |
| Bosworth, Kilworth & Mowsley | 68 |
| Great Bowden | 68 |
| Tilton, Hungarton & Tugby | 67 |
| | |





| serious acquisitive crime (NI16) | latest month | 10/11 YTD | 10/11 Target | +/- target | |
|----------------------------------|-----------------|--------------|-----------------|---------------|--|
| 0 200 400 600 800 | 52 | 368 | 450 | -82 | |
| burglary dwelling | 21 | 121 | 122 | -1 | |
| theft from vehicle | 17 | 186 | 233 | -47 | |
| theft twoc | 14 | 52 | 54 | -2 | |
| robbery 0 1 10 15 20 25 | 0 | 9 | 8 | 1 | |

| other acquisitive crime | latest month | 10/11 YTD | 10/11 Target | +/- target | |
|----------------------------------|-----------------|--------------|-----------------|---------------|--|
| 0 500 1000 1500 | 66 | 742 | 784 | -42 | |
| burglary other 0 100 200 300 400 | 16 | 185 | 205 | -20 | |
| other theft 0 300 600 900 | 50 | 557 | 568 | -11 | |

 $Designed \ by \ Jeff \ Hardy. \ Produced \ by \ the \ Research \ and \ Information \ Team, \ Leicestershire \ County \ Council$

Data Source : Leicestershire Constabulary CIS (provided by the Performance Review Team)

Contact: jefferson.hardy@leics.gov.uk. 0116 305 7342