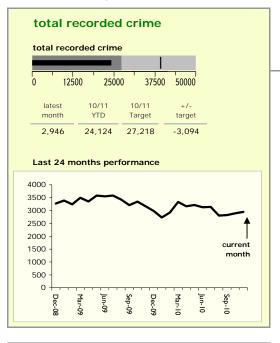
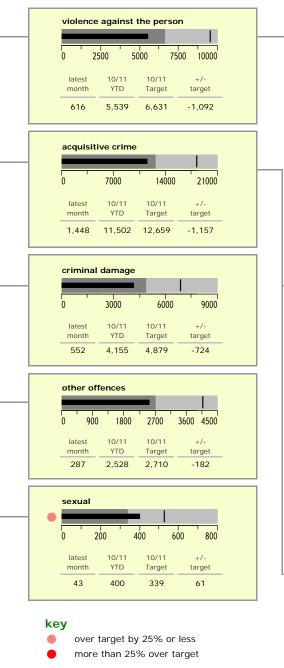
Leicester City: crime reduction dashboard 2010/11: November 2010







national indicators		
NI15 : serious violent crime	0.53	
NI20: assault with less serious injury	8.97	
NI16: serious acquisitive crime	20.74	
(Rate per 1,000 population)		

top 10 high crime areas	recorded offences 10/11 YTD
Cstle-City Centre	3,820
Cstle-De Montfort Street	735
Abb-Abbey Park	579
Cstle-De Monftfort University	484
Bleys-Glenfield Hospital	359
Cstle-Victoria Park	348
Cstle-Princess Road West	302
Wcotes-Ridley Street	272
Humb-Quakesick Spinney	267
Fosse-Woodgate	251







other acquisitive crime	latest month	10/11 YTD	10/11 Target	+/- target	
0 4000 8000 12000	940	7,457	7,916	-459	
burglary other	135	1,098	1,480	-382	
other theft 0 2500 5000 7500 10000	805	6,359	6,436	-77	

 $Designed \ by \ Jeff \ Hardy. \ Produced \ by \ the \ Research \ and \ Information \ Team, \ Leicestershire \ County \ Council$

Data Source: Leicestershire Constabulary CIS (provided by the Performance Review Team)

Contact jefferson.hardy@leics.gov.uk. 0116 305 7342