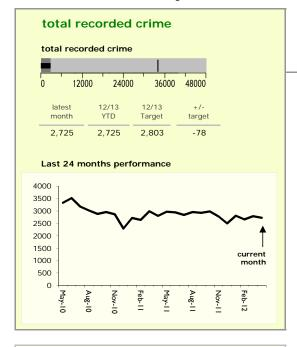

Leicestershire County: crime reduction dashboard 2012/13: April 2012





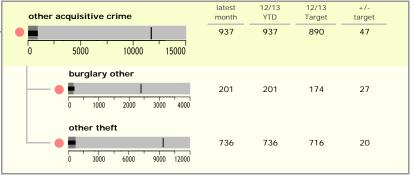
national indicators	
NI15: serious violent crime	0.13
NI20: assault with less serious injury	2.08
NI16 : serious acquisitive crime	10.24
(Rate per 1,000 population)	

top 10 high crime areas	recorded offences 12/13 YTD
Loughborough Centre West	63
Loughborough Toothill Road	47
Coalville Centre	44
Fosse Park	42
Hinckley Town Centre	42
Melton Craven West	40
Loughborough Bell Foundry	31
Loughborough Centre South	29
Blaby North	22
Thurmaston North West	22



			Tial	eicestershire county Council
serious violent crime (NI15)	latest month	12/13 YTD	12/13 Target	+/- target
0 50 100 150 200 250 300	7	7	13	-6
assault with less serious injury (NI 20*)) 111	111	212	-101
assault without injury 0 600 1200 1800 2400	229	229	189	40
other violence against the person 0 800 1600 2400 3200	127	127	206	-79
serious acquisitive crime (NI16)	latest month	12/13 YTD	12/13 Target	+/- target
0 2000 4000 6000 8000	547	547	432	115
burglary dwelling	213	213	134	79
theft from vehicle				

burglary dwelling				
0 1000 2000 3000	213	213	134	79
theft from vehicle	276	276	215	61
theft twoc	49	49	65	-16
robbery	9	9	18	-9



Designed by Jeff Hardy. Produced by the Research and Information Team, Leicestershire County Council

Data Source: Leicestershire Constabulary CIS (provided by the Performance Review Team)

Contact: jefferson.hardy@leics.gov.uk. 0116 305 7342