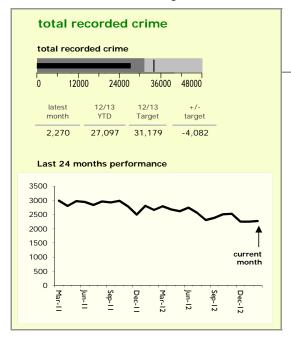
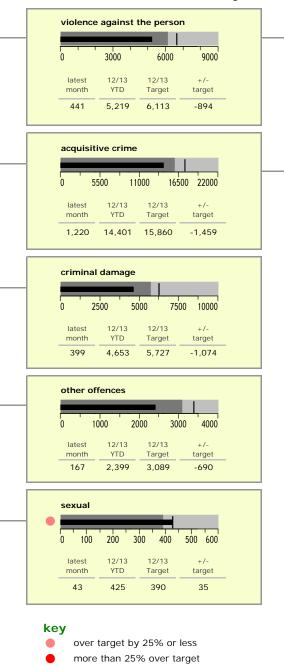
## Leicestershire County: crime reduction dashboard 2012/13: February 2013



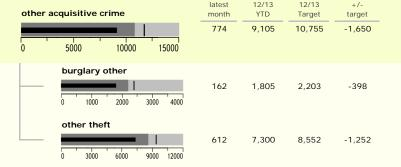


national indicators		
NI15 : serious violent crime	0.18	
NI20: assault with less serious injury	3.01	
NI16 : serious acquisitive crime	9.01	
(Rate per 1,000 population)		

top 10 high crime areas	recorded offences 12/13 YTD
Loughborough Centre West	607
Hinckley Town Centre	475
Loughborough Toothill Road	459
Melton Craven West	451
Fosse Park	437
Coalville Centre	356
Loughborough Bell Foundry	306
Loughborough Centre South	257
Castle Donington West & Donington Park	238
Thurmaston North West	236



12/13 12/13 latest serious violent crime (NI 15) month YTD Target target 10 103 109 -6 150 200 250 300 100 assault with less serious injury (NI 20\*) 153 1,770 2,157 -387 2000 3000 assault without injury 152 1,907 1,974 -67 2400 1200 1800 other violence against the person 1,439 -434 126 1,873 2400 12/13 latest 12/13 +/serious acquisitive crime (NI 16) month YTD Target target 446 5,296 5,105 191 2000 4000 6000 burglary dwelling 147 1,932 1.852 80 3000 theft from vehicle 237 2,683 2,394 289 theft twoc 48 534 653 -119 1000 1500 robbery 14 147 206 -59 300 12/13 12/13 other acquisitive crime month YTD Target target 774 9,105 10,755 -1,650



Designed by Jeff Hardy. Produced by the Research and Insight Team, Leicestershire County Council Data Source: Leicestershire Constabulary CIS (provided by the Performance Review Team)

Contact: karen.earp@leics.gov.uk. 0116 305 7260