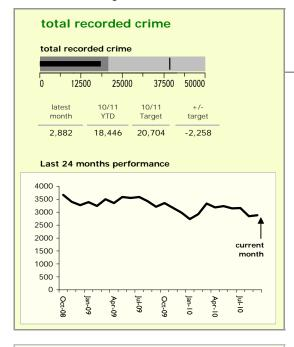
Leicester City: crime reduction dashboard 2010/11: September 2010



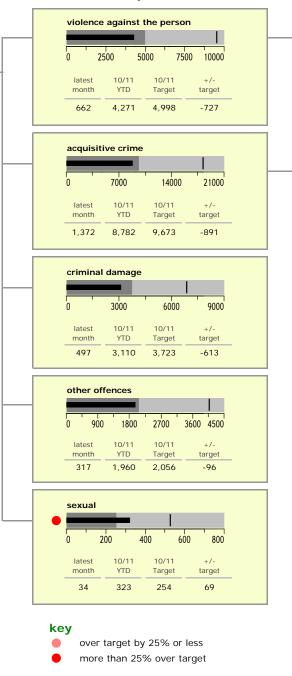


national indicators

NI15 : serious violent crime0.50NI20 : assault with less serious injury8.97NI16 : serious acquisitive crime20.98


(Rate per 1,000 population)

top 10 high crime areas	recorded offences 10/11 YTD	
Cstle-City Centre	2,823	
Cstle-De Montfort Street	534	
Abb-Abbey Park	464	
Cstle-De Monftfort University	336	
Bleys-Glenfield Hospital	281	
Cstle-Victoria Park	276	
Cstle-Princess Road West	232	
Wcotes-Ridley Street	210	
Fosse-Woodgate	196	
Humb-Quakesick Spinney	188	



latest 10/11 10/11 +/serious violent crime (NI 15) month YTD Target target 13 73 110 -37 200 assault with less serious injury (NI 20*) 180 1,313 1,896 -583 2000 3000 4000 5000 -33.75%* assault without injury 1,265 292 1,557 2000 2500 1000 1500 other violence against the person 1,328 1,727 2700 3600 * LAA reduction target of 3%

serious acquisitive crime (NI 16)	latest month	10/11 YTD	10/11 Target	+/- target	
0 3000 6000 9000	459	3,069	3,633	-564	
burglary dwelling	169	1,106	1,318	-212	
theft from vehicle	175	1,271	1,441	-170	
theft twoc	68	369	469	-100	
robbery 0 300 600 900	47	323	405	-82	



Designed by Jeff Hardy. Produced by the Research and Information Team, Leicestershire County Council

Data Source : Leicestershire Constabulary CIS (provided by the Performance Review Team)

Contact jefferson.hardy@leics.gov.uk. 0116 305 7342