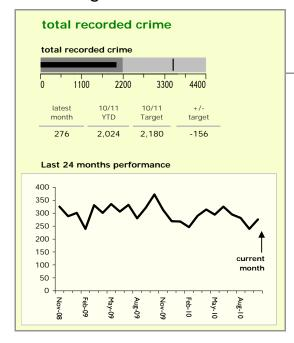

Harborough District: crime reduction dashboard 2010/11: October 2010



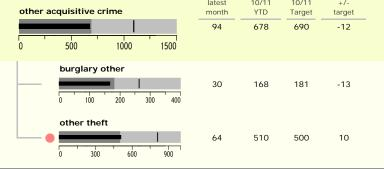


national indicators NI15: serious violent crime 0.12 NI20: assault with less serious injury 2.27 NI16: serious acquisitive crime 6.54 (Rate per 1,000 population)

top 10 high crime areas	recorded offences 10/11 YTD
Lutterworth Centre & East	160
Little Bowden South	138
Market Harborough Coventry Road	123
Misterton, Gilmorton & Swinford	91
Market Harborough Centre	74
Mkt Harb. East & Welland Ind. Est.	70
Ullesthorpe & Magna Park	68
Tilton, Hungarton & Tugby	65
Greater Billesdon	61
Great Bowden	61



Leicestershire County Council latest 10/11 10/11 +/serious violent crime (NI 15) month YTD Target target 0 6 15 -9 assault with less serious injury (NI 20*) 13 109 167 -58 -37.73%* 200 300 assault without injury 20 130 31 other violence against the person 15 136 200 300 * LAA reduction target of 3% 10/11 10/11 latest +/serious acquisitive crime (NI16) month YTD Target target 41 314 384 -70 400 600 800 burglary dwelling 8 100 2 theft from vehicle 22 169 200 -31 theft twoc 10 38 51 -13 150 robbery 0 other acquisitive crime YTD month Target target



Designed by Jeff Hardy. Produced by the Research and Information Team, Leicestershire County Council

Data Source: Leicestershire Constabulary CIS (provided by the Performance Review Team)

Contact: jefferson.hardy@leics.gov.uk. 0116 305 7342