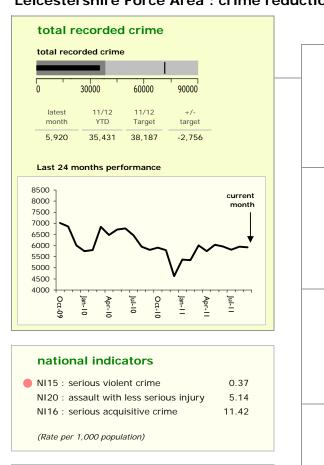
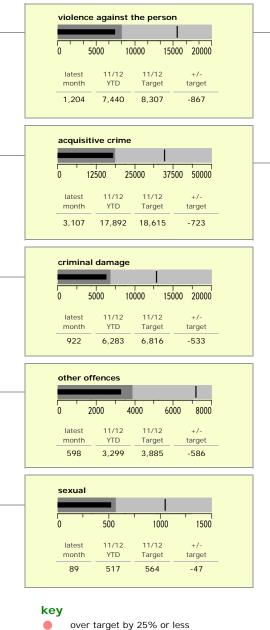
Leicestershire Force Area: crime reduction dashboard 2011/12: September 2011






top 10 high crime areas	recorded offences 11/12 YTD
Cstle-City Centre	2,975
Cstle-De Montfort Street	399
Abb-Abbey Park	386
Loughborough Centre West	357
Bleys-Glenfield Hospital	345
Cstle-De Monftfort University	336
Fosse Park	302
Cstle-Victoria Park	280
Hinckley Town Centre	276
Loughborough Toothill Road	272



more than 25% over target

latest 11/12 11/12 +/serious violent crime (NI15) YTD month Target target 36 36 182 146 200 300 400 500 600 assault with less serious injury (NI 20*) 303 2,496 2,814 -318 2000 4000 6000 8000 assault without injury 2,605 2,657 -52 other violence against the person 316 -533 2,157 2,690 3400 5100 1700 11/12

serious acquisitive crime (NI16)	month	YTD	Target	target	
0 6000 12000 18000	912	5,552	6,141	-589	
burglary dwelling 0 2000 4000 6000	279	1,866	2,101	-235	
theft from vehicle	436	2,511	2,833	-322	
theft twoc	123	660	780	-120	
robbery 0 500 1000 1500	74	515	427	88	



Designed by Jeff Hardy. Produced by the Research and Information Team, Leicestershire County Council

Data Source: Leicestershire Constabulary CIS (provided by the Performance Review Team)

Contact jefferson.hardy@leics.gov.uk. 0116 305 7342