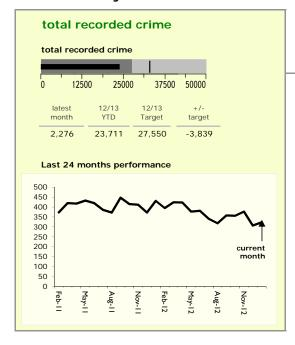
Leicester City: crime reduction dashboard 2012/13: January 2013






national indicators

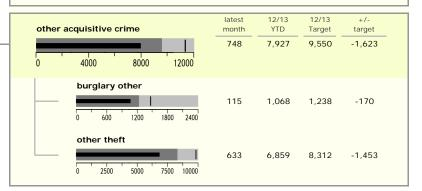
NI15: serious violent crime 0.45 NI20: assault with less serious injury 7.19 NI16: serious acquisitive crime 16.93

(Rate per 1,000 population)

top 10 high crime areas	recorded offences 12/13 YTD
Cstle-City Centre	445
Cstle-De Montfort Street	290
StPet*-St George's Retail Park	275
Cstle-Princess Road West	269
Fmen-Knighton Fields West	264
Cstle-Victoria Park	261
Wcotes-Ridley Street	245
StMatt*-St Marks	211
Nparks*-New College	195
Stone-St James Road	184



12/13 12/13 +/latest serious violent crime (NI 15) month YTD Target target 10 110 162 -52 200 300 assault with less serious injury (NI 20*) 143 1,753 2,134 -381 2000 3000 assault without injury 243 2,160 2,057 103 1000 2000 2500 1500 other violence against the person 117 1,333 1,676 -343 2700 12/13 12/13 latest +/serious acquisitive crime (NI 16) month YTD Target target 449 4,128 4,718 -590 6000 9000 burglary dwelling 178 1.559 1.752 -193 2100 theft from vehicle 183 1,729 1,928 -199 theft twoc 37 370 431 -61 1200



51

470

607

-137

robbery

Designed by Jeff Hardy. Produced by the Research and Insight Team, Leicestershire County Council Data Source: Leicestershire Constabulary CIS (provided by the Performance Review Team)

Contact: karen.earp@leics.gov.uk. 0116 305 7260